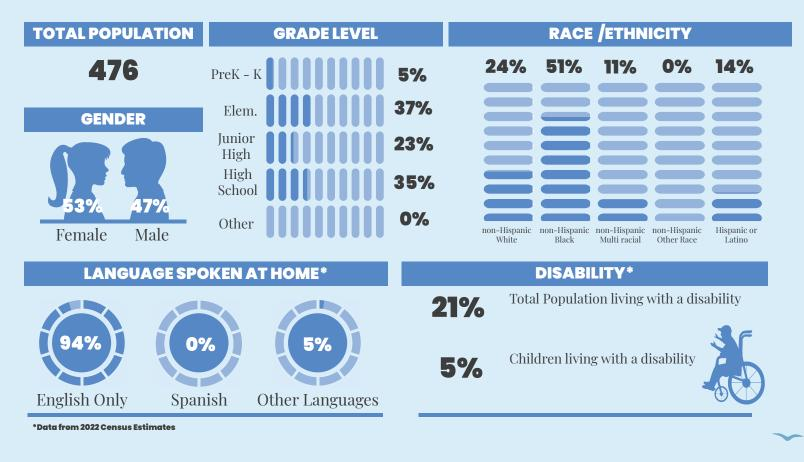
WeTHRIVE!<sup>™</sup> School Data Profile



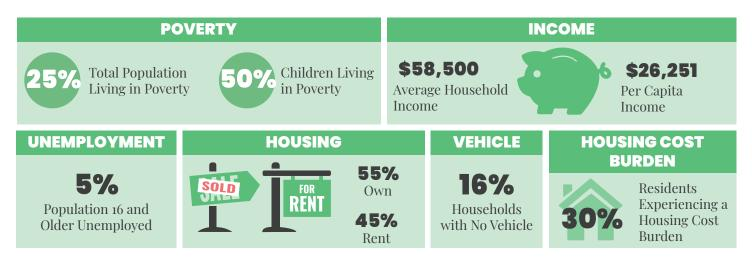


#### DEMOGRAPHICS | 2022 - 2023 SCHOOL YEAR





## ECONOMIC STABILITY | 2022

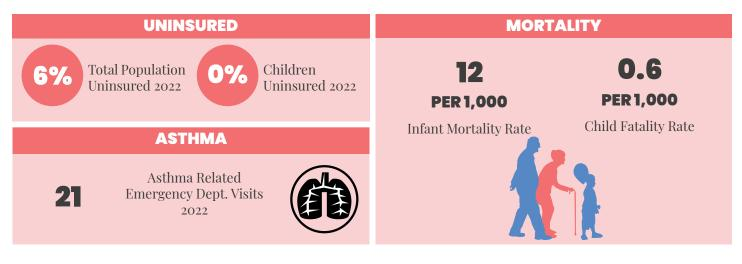


#### NEIGHBORHOOD & BUILT ENVIRONMENT | 2022

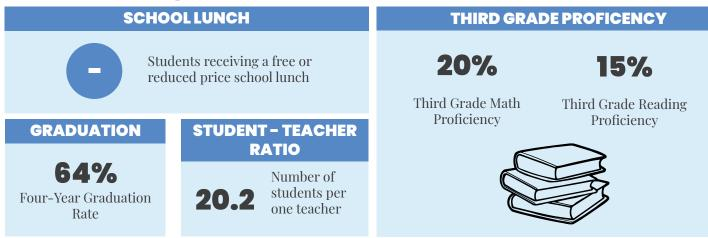
AGE OF HOME	WALKABILITY	INTERNET ACCESS		SS	DISCONNECTED YOUTH	
<b>93%</b> Homes Built Before 1979	ABOVE AVERAGE WALKABILITY	<b>79%</b>	Households with Internet Access		<b>30%</b> Youth 16-19 who are Neither School	
MOTOR VEHICLE CRASHES				FOOD ACCESS		
ANE	Motor Vehicle Crashes <b>14%</b> Involving a Teenager		<b>19%</b> Children that live beyond 0.5 miles from a supermarket			
	Motor Vehicle (	Crashes			GREEN SPACE	
	<b>32%</b> school	1 0.25 miles of a	4	15%	Ground Surface in the community that is Green Space	



### HEALTHCARE & HEALTH OUTCOMES | 2018-2022



#### SCHOOL METRICS | 2022 - 2023 SCHOOL YEAR



## WeTHRIVE! IN LOCKLAND SCHOOL DISTRICT

During the 2022–2023 school year, Lockland Schools hosted numerous community events to engage and connect with families throughout the school district including a Multi-Cultural Fair, Open House and Reading and Math Night. The district was also able to increase participation in afterschool programs by offering seven new programs throughout the school year. Staff at Lockland Local Schools met with WeTHRIVE! staff 7 times to plan and implement health and wellness initiatives.





# **CONTACT US**

WeTHRIVE! 250 William Howard Taft Rd Cincinnati, Ohio 45219 (513) 946.7800

### www.WatchUsThrive.org

# WE'RE SOCIAL!

Follow us on your favorite social media platform



# @WATCHUSTHRIVE

Use the QR Code below for additional information about the data in this report.







**PREVENT. PROMOTE. PROTECT.**